

Contribution of the MTG/IRS radiance assimilation in the characterization of the atmospheric chemical composition

Francesca Vittorioso, Nadia Fourrié, Vincent Guidard, Marine Claeyman, Jérôme Vidot

▶ To cite this version:

Francesca Vittorioso, Nadia Fourrié, Vincent Guidard, Marine Claeyman, Jérôme Vidot. Contribution of the MTG/IRS radiance assimilation in the characterization of the atmospheric chemical composition. 5th IASI conference, Dec 2021, Évian-les-bains, France. meteo-03658351

HAL Id: meteo-03658351 https://meteofrance.hal.science/meteo-03658351v1


Submitted on 3 May 2022

HAL is a multi-disciplinary open access archive for the deposit and dissemination of scientific research documents, whether they are published or not. The documents may come from teaching and research institutions in France or abroad, or from public or private research centers.

L'archive ouverte pluridisciplinaire **HAL**, est destinée au dépôt et à la diffusion de documents scientifiques de niveau recherche, publiés ou non, émanant des établissements d'enseignement et de recherche français ou étrangers, des laboratoires publics ou privés.



Contribution of the MTG/IRS radiance assimilation in the characterization of the atmospheric chemical composition



Francesca Vittorioso, Nadia Fourrié, Vincent Guidard, Marine Claeyman^(*), Jérôme Vidot

CNRM, Université de Toulouse, Météo-France, CNRS, Toulouse, France (*)Thales Alenia Space, Cannes, France

francesca.vittorioso@meteo.fr

I. Introduction

Air quality can deeply affect population health and environment. This is associated with <u>atmospheric composition near the surface</u>. It is influenced by local contributions (emissions), chemistry and small-scale and large-scale transport. Its modelling is complex because it involves several physical and chemical processes. Weather conditions, and especially winds, play an important role in dispersion or accumulation of chemical compounds and fine particles.

The observation system of the atmospheric chemical composition is mainly based on "in situ" measurements and observations from polar orbiting satellites. However, in situ measurements are few and very localized. Measurements from polar satellites, on the other hand, although nowadays very valid, are limited by the scanning of the satellite footprint. This often limits the study of the transport of a specific species. For this reason, having exploitable data from sounders based on geostationary satellites would represent an interesting improvement.

II. Modèle de Chimie Atmosphérique à Grande Echelle (MOCAGE)

Météo-France takes part to the <u>operational air quality forecasting system</u> with the MOCAGE chemistry-transport model (developed since 2000).

Three-dimensional model that covers the global scale (GLOB11), down to a smaller scales (e.g. MACC01), using two-way nested grids.

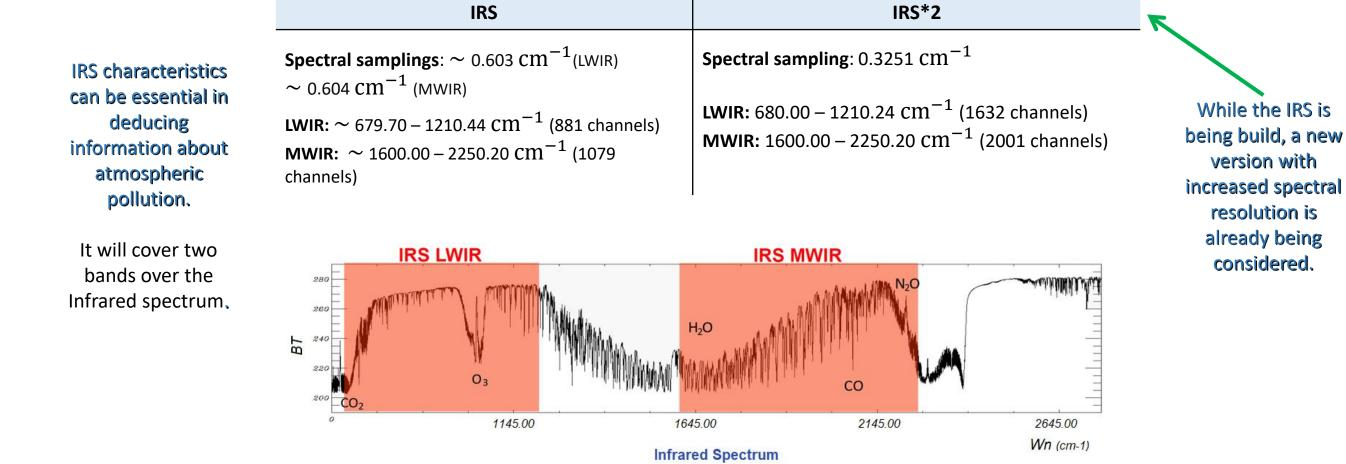
Non-uniform vertical resolution: 47 vertical altitude-pressure levels from the surface up to 5 hPa. A <u>60 hybrid levels</u> version is actually used in research mode: from surface, up to 0.1 hPa.

MOCAGE simulates gases, primary aerosols and secondary inorganic aerosols.

Meteorological forecasts (wind, pressure, temperature, specific humidity, precipitation) are used as input (e.g ARPEGE or ECMWF meteorological forecast from IFS).

III. Meteosat Third Generation (MTG) – Infrared Sounder (IRS)

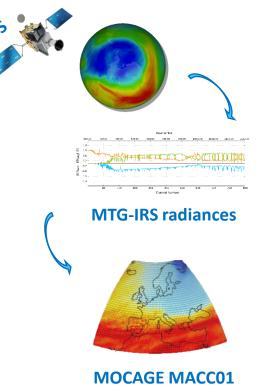
The **Infrared Sounder (IRS)**, which will be launched in 2023 on board the Meteosat Third Generation (**MTG**) geostationary series, will be able to provide \sim 6 km resolution data (over Europe), with a temporal sample of less than one hour.



MOCAGE GLOBAL DOMAIN
GLOB11 (1° x 1° grid)

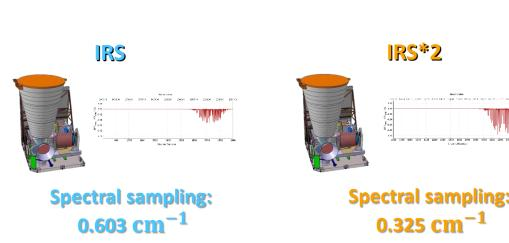
MOCAGE DOMAIN
MACCO1 (0.1° x 0.1°)

Evaluating the contribution of MTG/IRS radiance assimilation in a chemistry-transport model in order to characterize the atmospheric pollution over Europe

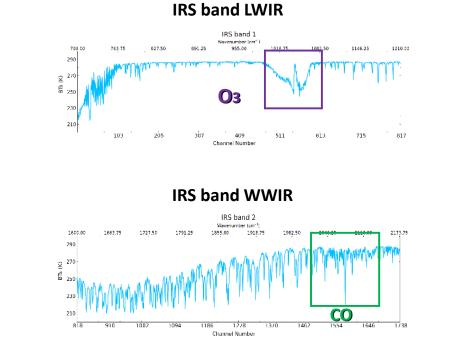


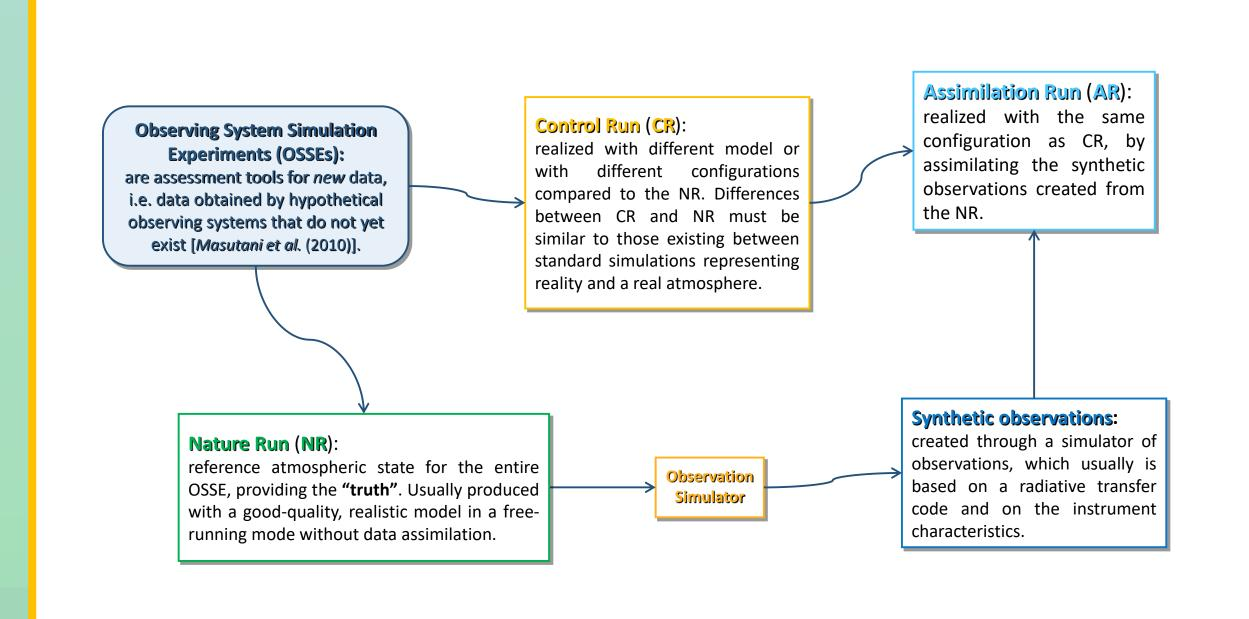
IV. GOALS

Studying the atmospheric pollution analysis quality as a function of the IRS spectral resolution: an IRS with increased resolution compared to the one at present under construction will be examined



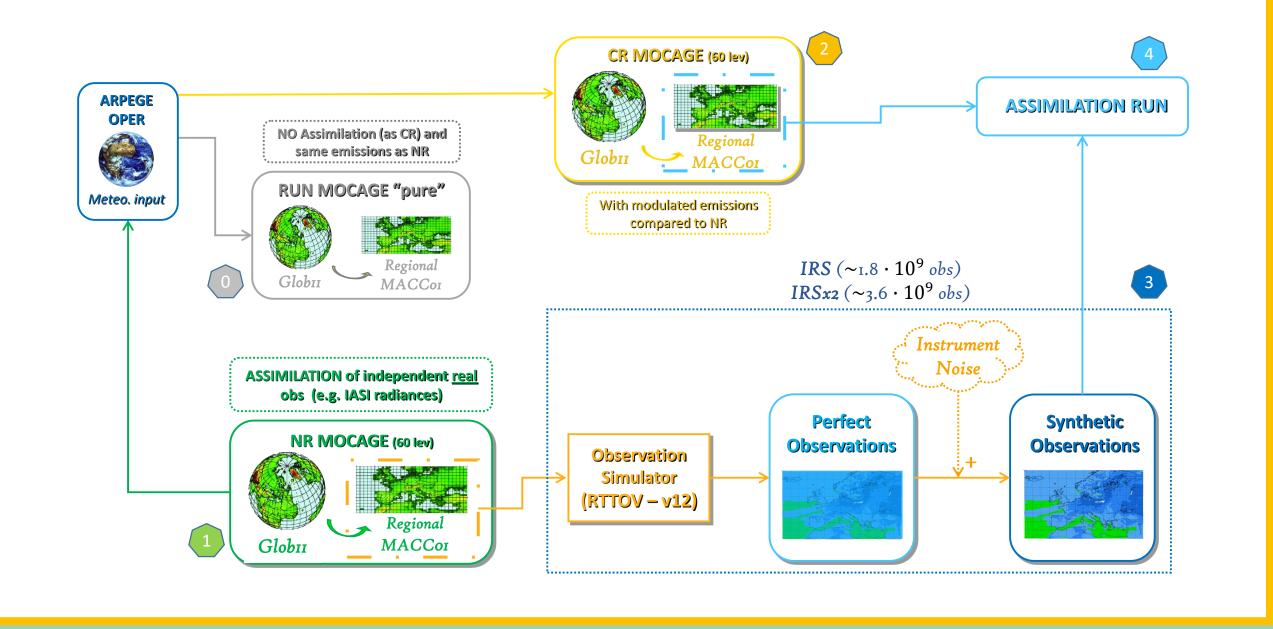
Main focus on Ozone and Carbon Monoxide



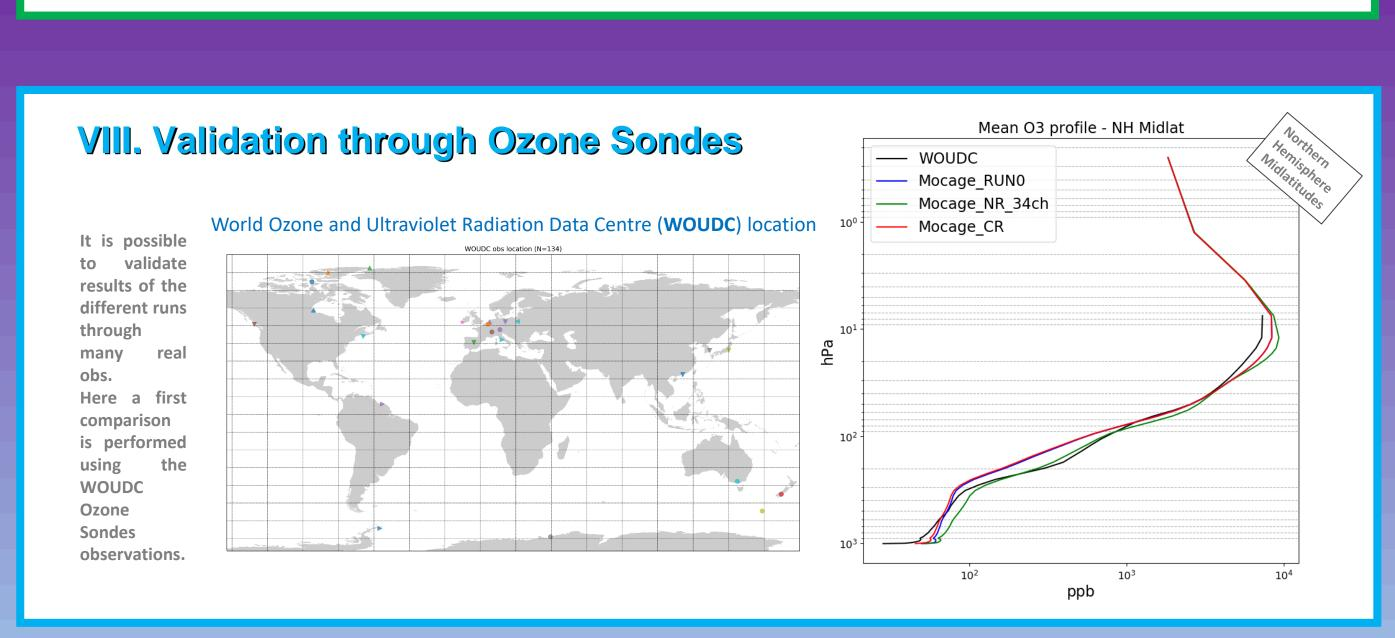


V. Observing
System Simulation
Experiments
(OSSEs)





VI. IASI L1C Ozone assimilation in MOCAGE (60 lev) Run over the period June-July 2019 with settings: Assimilation of 34 IASI channels in Ozone sensitive band (selected during another project) Bias correction + full R matrix diagnosed trough Desroziers method 01/06 - 15/07/2019 $\sum_{i} (NR_{i} - \overline{NR})(RUN0_{i} - \overline{RUN0})$ Mean Bias = $\frac{1}{N} \sum (NR_i - RUNO_i)$ $N_{days=45}$ $\sigma_{NR}\sigma_{RUN0}$ NR_i = daily average of the considered field from Nature Run σ = standard deviation $RUN0_i$ = daily average of the considered field from Run 0 \overline{NR} and $\overline{RUN0}$ = mean value MB O3 tc Correlation O3 tc -0,4 -0,1 0,1 0,4 0,7 0.5 Data Min = -0.2, Max = 3.1, Mean = 1.5 Data **Min = -0.6**, **Max = 1.0**, Mean = 0.7



VII. IRS observation simulations At this stage, only clear sky pixels have been simulated **Total Control of Control of

IX. Next steps

- Completing **Nature Run** in the present configuration + evaluating other configurations (amount of IASI channels to assimilate, error matrices, etc). NR1, NR2, NR3 choice
- Finalizing the evaluation of the Control Run
- Completing the IRS and IRS*2 observation simulations
- Assimilation Run
 Evaluation of the
- Evaluation of the IRS and IRS*2 Assimilation in MOCAGE



This PhD research received funding from Thales Alenia Space and Météo France.





